WEST SUSSEX COUNTY COUNCIL

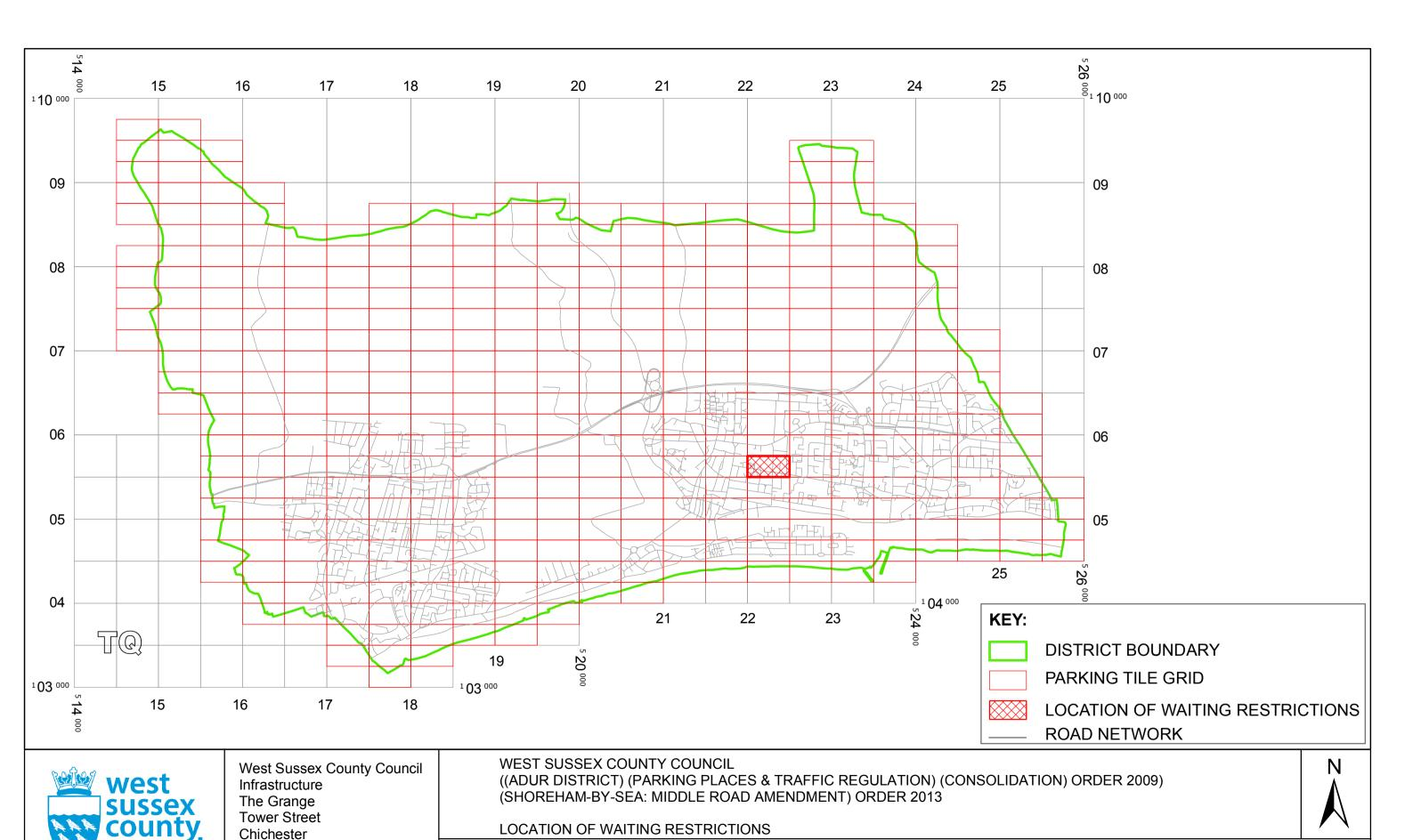
((ADUR DISTRICT)

(PARKING PLACES & TRAFFIC REGULATION)

(CONSOLIDATION) ORDER 2009)

(SHOREHAM-BY-SEA: MIDDLE ROAD AMENDMENT) ORDER 2013





Reproduced from or based upon 2008 Ordnance Survey mapping with permission of the Controller of HMSO (c) Crown Copyright reserved. Unauthorised reproduction infringes Crown copyright and may lead to prosecution or

civil proceedings West Sussex County Council Licence No. 100023447

SCALE: 1:40 000

DATE: 14/10/2013

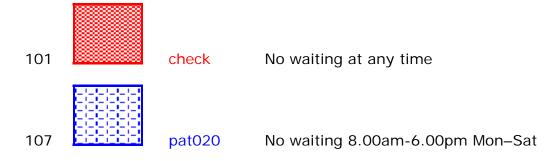
West Sussex

PO19 1RH

## **Key for Waiting Restrictions**

All areas over which the provision of the orders apply are defined by the shaded areas as shown on the following plans plus a contiguous area not indicated on the plans of verge and/or footway between the carriageway edge and the highway boundary. The plans in this schedule are based upon grid references of the Ordnance Survey National Grid defined by the OSGB 36 triangulation.

## **Prohibition of waiting**



## Free Limited Waiting



### WEST SUSSEX COUNTY COUNCIL ((ADUR DISTRICT) (PARKING PLACES & TRAFFIC REGULATION) (CONSOLIDATION) ORDER 2009)

# (SHOREHAM-BY-SEA: MIDDLE ROAD AMENDMENT) ORDER 2013

West Sussex County Council in exercise of their powers under Sections 1 (1) 2 (1) and (2), 4 (2), 45, 46, 49 and 53 and Part IV of Schedule 9 of the Road Traffic Regulation Act 1984 ("the Act") as amended and of all other enabling powers and after consultation with the Chief Officer of Police in accordance with Part III of Schedule 9 to the Act hereby make the following Order:-

- 1. This Order shall come into operation on the Fourteenth day of October 2013 and may be cited as "West Sussex County Council ((Adur District) (Parking Places & Traffic Regulation) (Consolidation) Order 2009) (Shoreham-by-Sea: Middle Road Amendment) Order 2013".
- 2. The "West Sussex County Council (Adur District) (Parking Places & Traffic Regulation) (Consolidation) Order 2009" is hereby amended by the replacement of the plan specified in the First Schedule to this Order, with the plan specified in the Second Schedule, attached hereto.

#### FIRST SCHEDULE Plan to be Replaced

TO2205NWS (Issue Number 1)

#### SECOND SCHEDULE Replacement Plan

TO2205NWS (Issue Number 2)

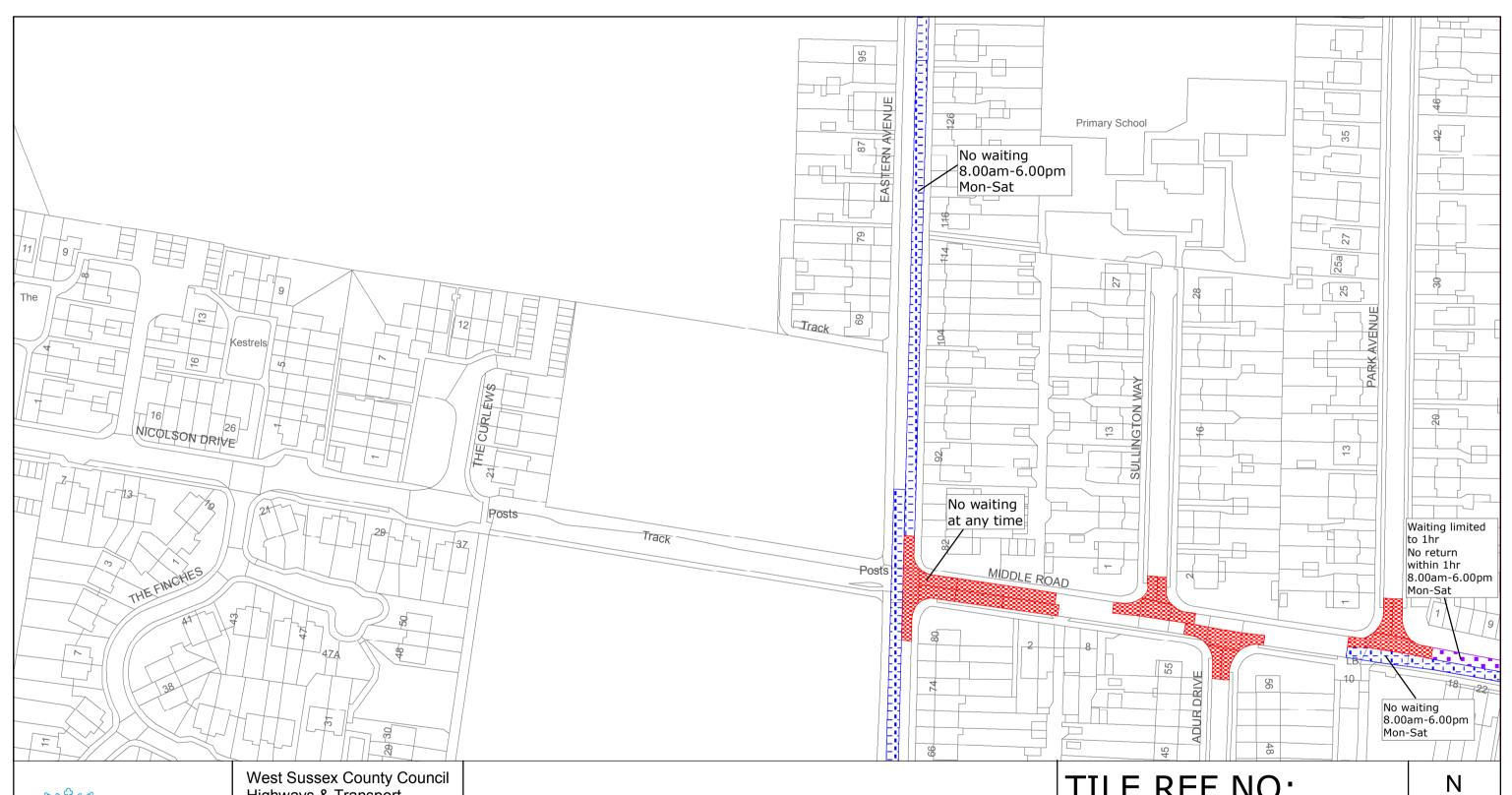
THE Common Seal of THE WEST SUSSEX COUNTY COUNCIL was hereto affixed the FOURTEENTH

day of OCTOBER 2013

**Authorised Signatory** 

ADR-1001-MM

04/08 DELEGATED ACHORITY





Highways & Transport The Grange **Tower Street** Chichester West Sussex PO19 1RH

ADUR DISTRICT: SHOREHAM/SOUTHWICK

WAITING RESTRICTIONS

Reproduced from or based upon 2010 Ordnance Survey mapping with permission of the Controller of HMSO (c) Crown Copyright reserved Unauthorised reproduction infringes Crown copyright and may lead to prosecution or civil proceedings West Sussex County Council Licence No. 100018485

TILE REF NO: **TQ2205NWS** 

SHEET ISSUE NO 2 SHEET ACTIVE FROM - 14/10/2013



at A3 size 1:1250